The Trail Inventory of Alaska Maritime NWR Homer, AK





Prepared By: Federal Highway Administration Central Federal Lands Highway Division May, 2012



TABLE OF CONTENTS

SECTION		<u>PAGE</u>
I.	TRAIL AND TRAIL FEATURE SUMMARIES	1 - 1
II.	TRAIL LOCATION MAPS	2 - 1
III.	TRAIL IDENTIFICATION LIST	3 - 1
IV.	TRAIL CONDITION RATING SHEETS	4 - 1
V.	TRAIL DEFICIENCY RATING SHEETS	5 - 1
VI.	PHOTOGRAPHIC SHEETS	6 - 1
VII.	GLOSSARY	i

Alaska Maritime NWR

Trail and Trail Feature Summaries

Trail Miles and Percentages by Surface Type and Condition

Trail Surface	Excel	lent	Total	
Туре	Miles	%	Miles	
Gravel	0.21	100%	0.21	
Asphalt	0.03	100%	0.03	
Boardwalk	0.28	100%	0.28	
Total	0.52	100%	0.52	

Trail Miles and Percentages by Trail Classification and Condition

Trail	Excel	lent	Total	
Classification	Miles	%	Miles	
тсз	0.03	100%	0.03	
TC4	0.18	100%	0.18	
TC5	0.31	100%	0.31	
Total	0.52	100%	0.52	

^{*}Admin Roads are included in the inventory but are not rated for condition.

Trail Features


Trail Number	Feature Type	Quantity	Grouped Feature	Milepost	Photo
T500	Sign	1	No	0.00	ALMA_C2_240 4
T500	Trailhead	1	No	0.00	ALMA_C2_240 5
T500	Sign	5	Yes	0.00	ALMA_C2_240 6
T500	Bridge -sf	180	No	0.02	ALMA_C2_240 7
T500	Begin Section	1	No	0.03	ALMA_C2_240 8
T500	Sign	6	Yes	0.11	ALMA_C2_240 9
T500	Bench	1	No	0.11	
T500	Culvert -If	25	No	0.11	
T500	Begin Section	1	No	0.11	ALMA_C2_241 2
T500	Begin Section	1	No	0.15	ALMA_C2_241 3
T500	Begin Section	1	No	0.16	ALMA_C2_241 0
T500	Begin Section	1	No	0.19	ALMA_C2_241 1
T500	Bench	2	No	0.20	
T500	Begin Section	1	No	0.25	ALMA_C2_241 4
T500	Begin Section	1	No	0.27	ALMA_C2_241 5
T500	Begin Section	1	No	0.31	ALMA_C2_241 8
T500	Sign	2	No	0.38	ALMA_C2_241 6
T500	Sign	12	Yes	0.38	ALMA_C2_241 7

sf - square feet


If - linear feet

cf - cubic feet

Alaska Maritime NWR Trail Location Map







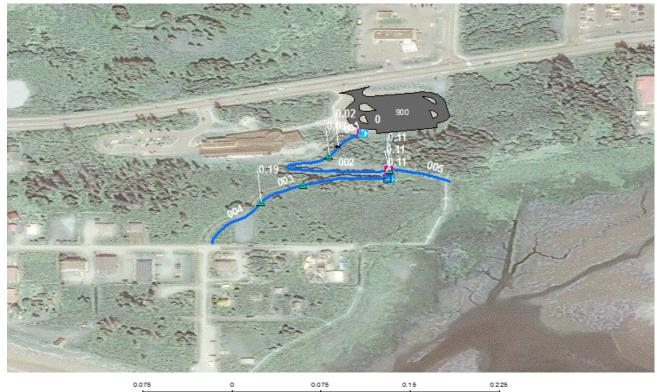


Trails ID

Station Name: Alaska Maritime NWR Org Code: 74500

Trail Number	Trail Name	Surface Type	SAMMS	Trail Mileage	Trail Description (Begin and End point of trail)
T500	Beluga Slough Trail	Asphalt	10050665	0.03	From Alaska Is. and Ocean VC Parking (Rte 900) to End of Section 008
T500	Beluga Slough Trail	Boardwalk	10034905	0.12	From Alaska Is. and Ocean VC Parking (Rte 900) to End of Section 008
T500	Beluga Slough Trail	Boardwalk	10050670	0.16	From Alaska Is. and Ocean VC Parking (Rte 900) to End of Section 008
T500	Beluga Slough Trail	Gravel	10050666	0.21	From Alaska Is. and Ocean VC Parking (Rte 900) to End of Section 008

TRAIL CONDITION





Trail Name: Beluga Slough Trail **Trail Number:** T500

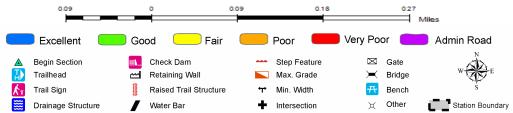
h Trail Refuge Name: Alaska Maritime NWR Region: 7

		l				1
Section Number	001	002	003	004	005	
Section Length (miles)	0.03	0.13	0.03	0.05	0.03	
SAMMS Number	10050665	10050666	10050670	10050666	10050670	l
Rating Date	06/11/2007	06/11/2007	06/11/2007	06/11/2007	06/11/2007	
Trail Section Information						
Trail Class	TC5	TC4	TC5	TC4	TC5	l
Surface Type	Asphalt	Gravel	Boardwalk	Gravel	Boardwalk	
Surface Firmness	Paved	Firm	Firm	Firm	Hard	
Width (inches)	120	120	120	120	120	
Average Grade (%)	3.0	3.0	3.0	3.0	3.0	
Average X-slope (%)	3.00	3.00	3.00	3.00	3.00	
Trail Condition Information						
Deferred Maintenance						l
CRV	\$13,777	\$46,554	\$53,244	\$17,906	\$53,244	
FCI	0.00	0.00	0.00	0.00	0.00	l
Condition	Excellent	Excellent	Excellent	Excellent	Excellent	l

Total Length: 0.52 Miles

TRAIL CONDITION





Trail Name: Beluga Slough Trail

Refuge Name: Alaska Maritime NWR Trail Number: T500 Total Length: 0.52 Miles Region: 7

Section Number	006	007	008	009
Section Length (miles)	0.10	0.03	0.11	0.01
SAMMS Number	10050670	10050666	10034905	10034905
Rating Date	06/11/2007	06/11/2007	06/11/2007	06/11/2007
Trail Section Information				
Trail Class	TC5	TC3	TC5	TC5
Surface Type	Boardwalk	Gravel	Boardwalk	Boardwalk
Surface Firmness	Hard	Firm	Firm	Firm
Width (inches)	120	100	100	100
Average Grade (%)	3.0	3.0	3.0	3.0
Average X-slope (%)	3.00	3.00	3.00	3.00
Trail Condition Information				
Deferred Maintenance				
CRV	\$177,480	\$8,953	\$162,690	\$14,790
FCI	0.00	0.00	0.00	0.00
Condition	Excellent	Excellent	Excellent	Excellent

Trail Condition TOTALS

Deferred Maintenance	CRV	FCI	Condition
	\$548,639	0.00	Excellent

TRAIL DEFICIENCY

No Deficiencies

TRAIL NUMBER: T500

STATION: Alaska Maritime NWR

DATE: 06/11/2007



Photo # ALMA_C2_2404 - MP 0.00 - Sign

TRAIL NUMBER: T500

STATION: Alaska Maritime NWR



Photo # ALMA_C2_2405 - MP 0.00 - Trailhead

TRAIL NUMBER: T500

STATION: Alaska Maritime NWR

DATE: 06/11/2007



Photo # ALMA_C2_2406 - MP 0.00 - Sign

TRAIL NUMBER: T500

STATION: Alaska Maritime NWR



Photo # ALMA_C2_2407 - MP 0.02 - Bridge -sf

TRAIL NUMBER: T500

STATION: Alaska Maritime NWR

DATE: 06/11/2007



Photo # ALMA_C2_2408 - MP 0.03 - Begin Section

TRAIL NUMBER: T500

STATION: Alaska Maritime NWR



Photo # ALMA_C2_2409 - MP 0.11 - Sign

TRAIL NUMBER: T500

STATION: Alaska Maritime NWR

DATE: 06/11/2007



Photo # ALMA_C2_2410 - MP 0.16 - Begin Section

TRAIL NUMBER: T500

STATION: Alaska Maritime NWR



Photo # ALMA_C2_2411 - MP 0.19 - Begin Section

TRAIL NUMBER: T500

STATION: Alaska Maritime NWR

DATE: 06/11/2007



Photo # ALMA_C2_2412 - MP 0.11 - Begin Section

TRAIL NUMBER: T500

STATION: Alaska Maritime NWR



Photo # ALMA_C2_2413 - MP 0.15 - Begin Section

TRAIL NUMBER: T500

STATION: Alaska Maritime NWR

DATE: 06/11/2007



Photo # ALMA_C2_2414 - MP 0.25 - Begin Section

TRAIL NUMBER: T500

STATION: Alaska Maritime NWR



Photo # ALMA_C2_2415 - MP 0.27 - Begin Section

TRAIL NUMBER: T500

STATION: Alaska Maritime NWR

DATE: 06/11/2007



Photo # ALMA_C2_2416 - MP 0.38 - Sign

TRAIL NUMBER: T500

STATION: Alaska Maritime NWR



Photo # ALMA_C2_2417 - MP 0.38 - Sign

TRAIL NUMBER: T500

STATION: Alaska Maritime NWR



Photo # ALMA_C2_2418 - MP 0.31 - Begin Section

Glossary of Terms and Abbreviations

Acc Info Accessibility information available at trailhead.

Action Action required to correct deficiency.

Admin Road Administration Road. Admin Roads signed and

advertised as trails are included in the trail inventory but

a condition assessment is NOT done.

Alt SAMMS SAMMS number of Alternate Facility Type.

Alt Type Alternate Facility Type. Trail lies on a feature such as a

levee, dam, administrative road or bridge, which has a

separate SAMMS number.

AvgGrade The average grade of the trail (%). The average of five

measurements for trails less than two miles and ten measurements for trails equal to or greater than 2 miles.

AvgSlope The average cross-slope of the trail (%). The average of

five measurements for trails less than two miles and ten measurements for trails equal to or greater than 2 miles.

Check Dam A small dam constructed across a drainage ditch, swale,

or channel to lower the speed of concentrated flows.

Condition Subjective rating of trail based on Facility Condition

Index (FCI):

FCI </= - .01 = Excellent FCI .02 - .05 = Good FCI .06 - .10 = Fair FCI .11 - .20 = Poor FCI > - .20 = Failed

Crib Wall Retaining wall.

Current

Replacement Value

(CRV)

The value of an asset determined by the estimated cost of

replacing it.

Def type Deficiency Type: Trail Structure, Drainage, Erosion,

Obstacle, Trail Location, Other.

Deferred

Maintenance (DM)

Maintenance that was not performed when scheduled.

i

Elem ID Unique identifier for each trail section: Org Code-Trail

Number-Section Number.

Facility

Condition Index (FCI)

DM/CRV

Grouped Features Grouped features include non-unique signs (mileposts,

interpretive signs, species identification, etc.), water bars, check dams, steps, drain and drainage dips. For any given grouped feature, a GPS point and photo are taken for the first occurrence only and the total number of features in the group are entered into the "quantity"

field of the data dictionary.

Info Type Type of accessibility information available at trailhead:

brochure, sign or other.

Item Item on which the "Action" (see above) will be

performed.

Manage_Use Managed use of the trail: HIKE, BIKE, NSPC (non-

specified), PACK, POR (portage), SNOWSHOE, XSKI

(cross-country ski), OTHER.

MP Distance of a trail feature or deficiency from the

Trailhead.

Puncheon Log footbridge used in area of poor drainage.

Raised Trail Structure Boardwalk, Turnpike, Puncheon.

T Class Trail Class: I-V (see Appendix? for trail class

descriptions).

Tr Desig Trail Designation: Standard (Std), National Historic Trail

(NHT), National Recreation Trail (NRT), National

Scenic Trail (NST).

Turnpike Trail tread elevated with dirt, rock or other aggregate

from parallel side ditches and held in place by logs.